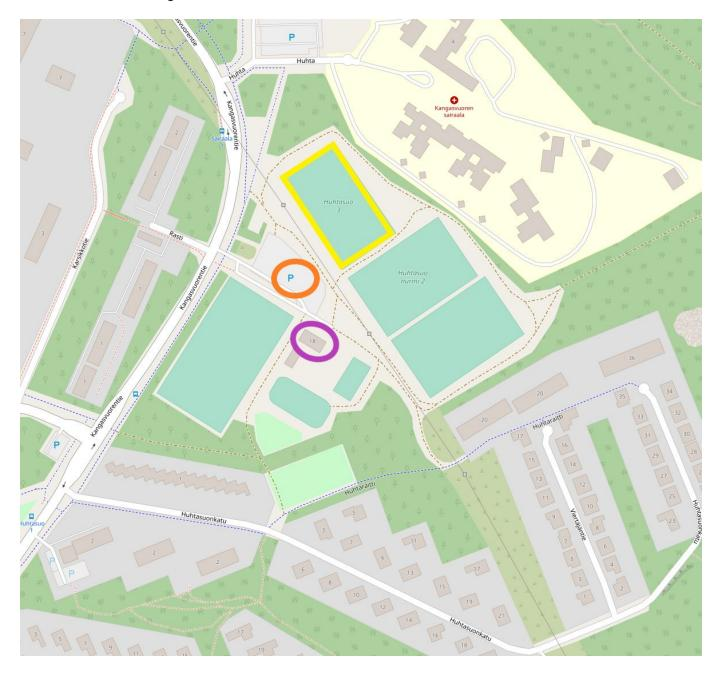
How to get there?

SUMMER SEASON 2020

Huhtasuon urheilukenttä (Kangasvuorentie 22)

Link to the map: https://osm.org/go/00hi1h6t

- The parking area (orange) is between the sand field and the grass fields
- The dressing rooms and toilets are in the building next to the grass fields (purple), the door is open
- The trainings are at the field number 3 (yellow)
- There is natural grass

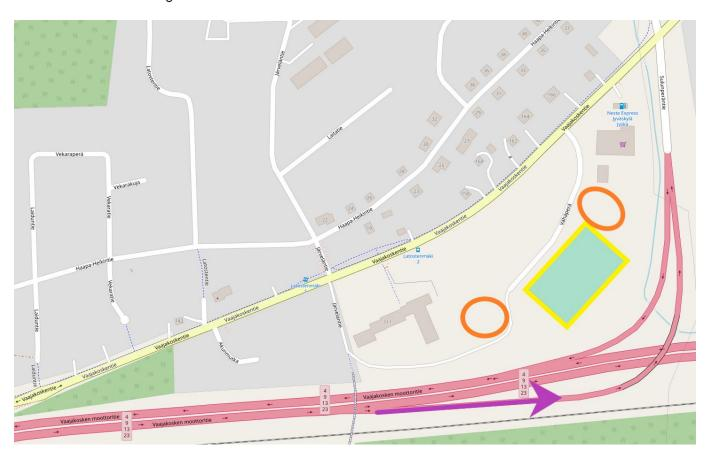


Jyskän tekonurmikenttä (Vähäperä 4)

Link to the map: https://osm.org/go/00hoEeRY

- If you come by car from Jyväskylä center, the intersection (purple) is Sulunperä
- There are several options for parking (orange) but no dressing rooms or toilets

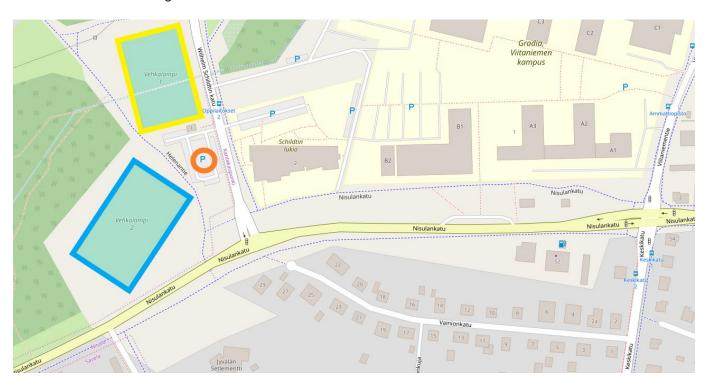
- There is artificial grass



Vehkalammen kenttä (Wilhelm Schildtin katu 1)

Link to the map: https://osm.org/go/00hgnQKc

- The field (yellow) is next to the football hall (blue, Vehkalampi 2 is a white bubble in real life)
- The parking area (orange) is next to the field
- There is no dressing room and the dry toilet is likely not in use
- There is artificial grass

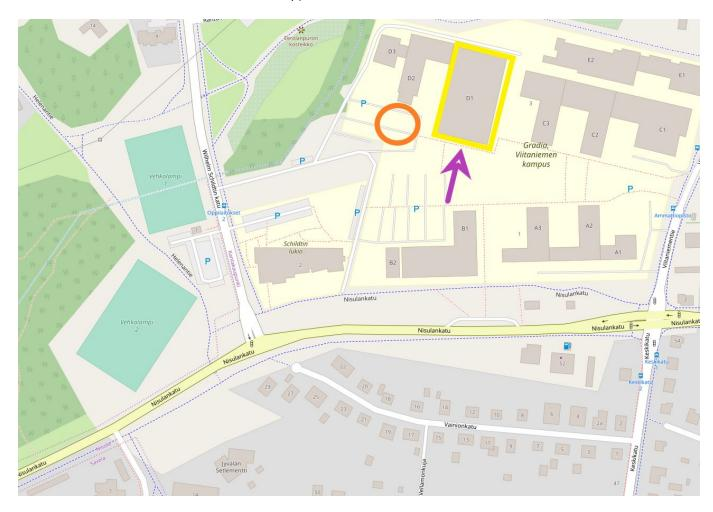


WINTER SEASON 2019-2020

Gradia, Viitaniemi D (Wilhelm Schildtin katu 4 - not an accurate address)

Link to the map: https://osm.org/go/00hgnQKc

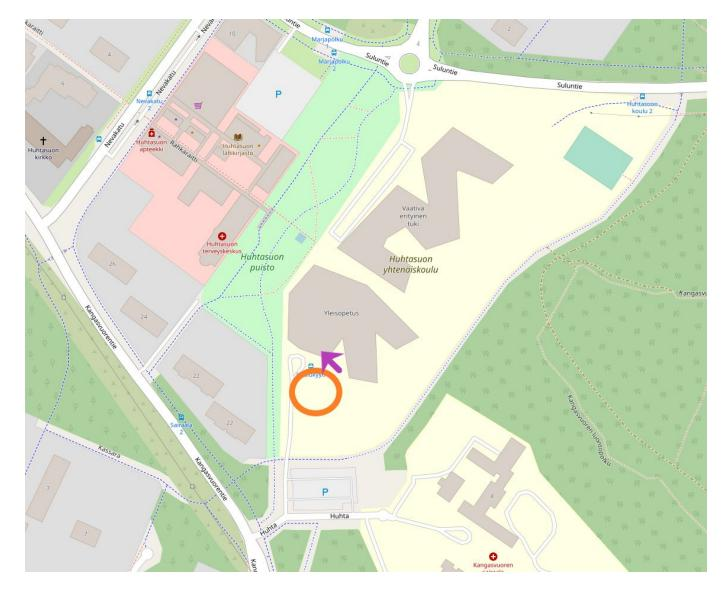
- The entrance (purple) of D building (yellow) is behind the class doors you can see a billiard table and people putting on the indoor sport shoes
- The parking area (orange) is next to D building and you should arrive via Wilhem Schildtin katu if you come by car
- The door (purple) is locked but there's someone in the lobby until the training starts (if you know you'll be late, contact +358400126971 asap)



Huhtasuon Yhtenäiskoulu (Kangasvuorentie 18 - not an accurate address)

Link to the map: https://osm.org/go/00hi1cmf

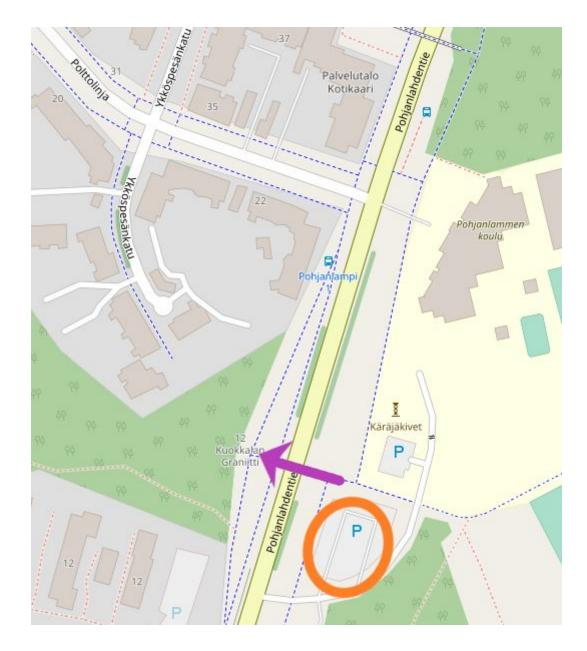
- The entrance (purple) of sport hall is behind a wall at the back of the parking area
- If you come by car you should drive via Kangasvuoretie → Huhta → then you see the correct parking area (orange) and the school on your left
- The door is locked but someone inside let you in (if you know you'll be late, contact +358400126971 asap)



Kuokkalan Graniitti (Pohjanlahdentie 12)

Link to the map: https://osm.org/go/00g3Xuwik-

- The entrance of Graniitti is a blue door and above it is the sign "Kuokkalan väestönsuoja"
- The parking area (orange) is on the other side of Pohjanlahdentie so if you come by car you need to go through the underpass (purple)
- Once you get in, walk through the tunnel the hall 1 is the farthest one



Pictures: Openstreetmap.org